# UNREALZOO: ENRICHING PHOTO-REALISTIC VIRTUAL WORLDS FOR EMBODIED AI AGENTS

Anonymous authors

Paper under double-blind review

#### ABSTRACT

The embodied artificial intelligence agents should be capable of sensing, reasoning, planning, and acting in complex open worlds, which are unstructured, high-dynamic, and uncertain. To apply agents in the real world, the realism of the simulated worlds is important for training and evaluating the built agents. This paper introduces UnrealZoo<sup>1</sup>, a rich collection of photo-realistic 3D environments that mimic the complexity and variability of the real world based on Unreal Engine. For embodied AI, we provide a diverse array of playable entities in the environments and a suite of tools, based on UnrealCV, for data collection, reinforcement learning, and evaluation. In the experiments, we benchmark the agent on visual navigation and tracking, two fundamental tasks for embodied vision agents, in complex open worlds. The results provide valuable insights into the strengths of enriching the diversity of the training environments and the challenges to current embodied vision agents in the open worlds, e.g., the latency in the closed-loop control to interact with the dynamic objects, reasoning the accordance of the spatial structure in the complex scenes.

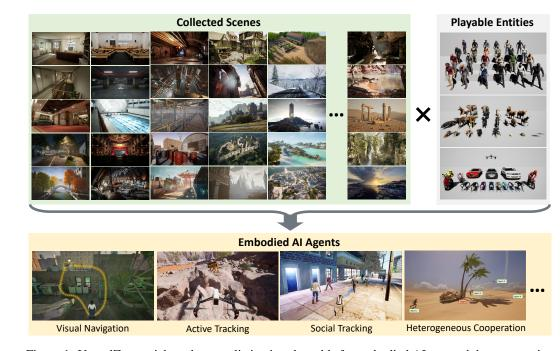


Figure 1: UnrealZoo enriches photo-realistic virtual worlds for embodied AI research by aggregating diverse scenes and playable entities. These environments facilitate the training and testing of embodied AI agents on tasks such as visual navigation, social tracking, and multi-agent cooperation, addressing challenges in open-world deployments.

<sup>&</sup>lt;sup>1</sup>Project page: https://unrealzoo.notion.site/

# 1 INTRODUCTION

055 056

Currently, embodied artificial intelligence (Embodied AI) agents are often *homebodies*, primarily confined to controlled indoor environments and rarely venturing outside to explore the diversity of the open world. While several simulators have advanced the field, including AI2-Thor (Kolve et al., 2017), OmniGibson (Li et al., 2023), VirtualHome (Puig et al., 2018), and Habitat (Puig et al., 2024), they often focus on specific scenarios, such as daily activities in homes, which limits the development of generalist embodied AI in open worlds. The lack of richness and variability in simulators hampers agents' ability to adapt and generalize to the diverse challenges of real-world environments, from bustling urban areas to rugged natural landscapes.

- 064 Thus, it is crucial to build diverse photo-realistic 3D virtual environments to simulate challenges in 065 open worlds for advancing embodied AI. Such environments will help agents develop robust skills to 066 sense, reason, plan, and control for accomplishing various tasks. By simulating complex scenarios and interactions, researchers can evaluate how embodied agents respond to uncertainty, adapt to dynamic 067 challenges, and learn from their experiences in a controlled yet rich context. This process not only 068 fosters the development of sophisticated perception and decision-making abilities but also enhances 069 the agents' capacity to collaborate with humans and other AI systems, paving the way for seamless integration into real-world applications. As these virtual worlds grow increasingly sophisticated, 071 incorporating realistic physics, intricate social dynamics, and varying levels of abstraction, they offer 072 the potential for agents to experience a wider spectrum of situations. This diversity is essential for 073 training robust agents that can generalize well to unseen environments and tasks. Furthermore, the 074 iterative feedback loop between the agents and environments will enable continuous improvement, 075 allowing agents to refine their skills through both simulated challenges and real-world encounters.
- 076 In this work, we introduce UnrealZoo, a comprehensive collection of photo-realistic virtual environ-077 ments set, based on Unreal Engine<sup>2</sup> and UnrealCV (Qiu et al., 2017), featuring a diverse range of complex open worlds and playable entities to advance research in embodied AI. This high-quality 079 set encompasses a wide range of complex indoor and outdoor scenes, such as houses, supermarkets, train stations, industrial factories, villages, temples, and natural landscapes, providing a platform 081 to study how AI agents perceive and interact within a variety of complex dynamic environments. Each environment is carefully crafted by artists to replicate realistic lighting, textures, and dynamics, 083 closely resembling real-world experiences. Our collection also includes diverse entities-humans, animals, robots, drones, motorbikes, and cars-each with unique appearances and movements, enabling 084 researchers to investigate the generalization of the agents on different embodiments. To enhance 085 usability, we have optimized UnrealCV and offer a suite of tools and APIs (UnrealCV+), including 086 environment augmentation, demonstration collection, and distributed training/testing. These tools 087 allow customization and extension of the environments to meet various research needs. This flexibility 088 ensures UnrealZoo remains adaptable as the field of embodied AI evolves. 089
- We conduct experiments to demonstrate the applicability of UnrealZoo for embodied AI. First, 090 we benchmark frames per second (FPS) across various commands, highlighting the significant 091 improvement in image rendering and multi-agent interactions with the UnrealCV+ API. We use 092 embodied visual navigation and tracking as two example tasks to benchmark embodied vision agents 093 in complex dynamic environments with moving objects and unstructured maps. We also introduce 094 a set of simple yet effective baseline methods for developing embodied vision agents, including 095 distributed online reinforcement learning algorithms, offline reinforcement learning algorithms, and a 096 reasoning framework for large vision-language models (VLMs). Our evaluations across different 097 settings emphasize the importance of diverse training environments for enhancing agent generalization 098 and robustness, the necessity of low latency in closed-loop control to handle dynamic factors, and the 099 potential of reinforcement learning for training agents to navigate complex scenes.
- Our contributions can be summarized in the following: 1) We build UnrealZoo, a collection of 100 high-quality photo-realistic scenes and a set of playable entities with diverse features, covering 102 the most challenging to embodied AI agents in open worlds. 2) We optimize the communication 103 efficiency of UnrealCV APIs and provide easy-to-use Gym interfaces with a toolkit for diverse 104 requirements. 3) We conduct experiments to demonstrate the usability of UnrealZoo, showing the 105 importance of the diversity of the environments to the embodied agents, and analyzing the limitations 106 of the current RL-based and VLM-based agents in the open worlds.

<sup>107</sup> 

<sup>&</sup>lt;sup>2</sup>www.unrealengine.com

Table 1: The comparison with related photo-realistic virtual worlds for embodied AI. The comparison of visual realism across different engines is presented in Figure 6 and the emoji descriptions are listed in Table 6. (Unstr. Terr. indicating the presence of unstructured terrain. Nav. Sys. specifying whether the agent in the environment includes an autonomous navigation system.)

-	Virtual	Scene:	Scene:	Scene:	Scene:	Agent:	Agent:	Agent:
	Worlds	Categories	Scale Level	Unstr. Terr.	Base Engine	Body	Nav. Sys.	Multi-agent
	VirtualHome	<b>_</b>	Room	-	Unity		√	√
	AI2THOR	<b>_</b>	Room	-	Unity	🤵 🤖	-	-
	ThreeDWorld	🛖 🛗 🗻	Room, Building, Landscape	$\checkmark$	Unity	🧕 🖄 🚑	-	√
	OmniGibson	<b>_</b>	Room	-	Omniverse	-	-	-
	Habitat 3.0	<b>_</b>	Room	-	Habitat-Sim	👳 🤖	$\checkmark$	√
	CARLA	A A	Building, Town	-	UE 4	<del>(</del>	-	√
	AirSim	AA.	Building, Town, Landscape	-	UE 4	₩.	-	√
	LEGENT	<b>_</b>	Room, Building	$\checkmark$	Unity	🤵 🤖	$\checkmark$	-
	V-IRL	in 1997 - 1997 - 1997 - 1997 - 1997 - 1997 - 1997 - 1997 - 1997 - 1997 - 1997 - 1997 - 1997 - 1997 - 1997 - 1997 - 1997 - 1997 - 1997 - 1997 - 1997 - 1997 - 1997 - 1997 - 1997 - 1997 - 1997 - 1997 - 1997 - 1997 - 1997 - 1997 - 1997 - 1997 - 1997 - 1997 - 1997 - 1997 - 1997 - 1997 - 1997 - 1997 - 1997 - 1997 - 1997 - 1997 - 1997 - 1997 - 1997 - 1997 - 1997 - 1997 - 1997 - 1997 - 1997 - 1997 - 1997 - 1997 - 1997 - 1997 - 1997 - 1997 - 1997 - 1997 - 1997 - 1997 - 1997 - 1997 - 1997 - 1997 - 1997 - 1997 - 1997 - 1997 - 1997 - 1997 - 1997 - 1997 - 1997 - 1997 - 1997 - 1997 - 1997 - 1997 - 1997 - 1997 - 1997 - 1997 - 1997 - 1997 - 1997 - 1997 - 1997 - 1997 - 1997 - 1997 - 1997 - 1997 - 1997 - 1997 - 1997 - 1997 - 1997 - 1997 - 1997 - 1997 - 1997 - 1997 - 1997 - 1997 - 1997 - 1997 - 1997 - 1997 - 1997 - 1997 - 1997 - 1997 - 1997 - 1997 - 1997 - 1997 - 1997 - 1997 - 1997 - 1997 - 1997 - 1997 - 1997 - 1997 - 1997 - 1997 - 1997 - 1997 - 1997 - 1997 - 1997 - 1997 - 1997 - 1997 - 1997 - 1997 - 1997 - 1997 - 1997 - 1997 - 1997 - 1997 - 1997 - 1997 - 1997 - 1997 - 1997 - 1997 - 1997 - 1997 - 1997 - 1997 - 1997 - 1997 - 1997 - 1997 - 1997 - 1997 - 1997 - 1997 - 1997 - 1997 - 1997 - 1997 - 1997 - 1997 - 1997 - 1997 - 1997 - 1997 - 1997 - 1997 - 1997 - 1997 - 1997 - 1997 - 1997 - 1997 - 1997 - 1997 - 1997 - 1997 - 1997 - 1997 - 1997 - 1997 - 1997 - 1997 - 1997 - 1997 - 1997 - 1997 - 1997 - 1997 - 1997 - 1997 - 1997 - 1997 - 1997 - 1997 - 1997 - 1997 - 1997 - 1997 - 1997 - 1997 - 1997 - 1997 - 1997 - 1997 - 1997 - 1997 - 1997 - 1997 - 1997 - 1997 - 1997 - 1997 - 1997 - 1997 - 1997 - 1997 - 1997 - 1997 - 1997 - 1997 - 1997 - 1997 - 1997 - 1997 - 1997 - 1997 - 1997 - 1997 - 1997 - 1997 - 1997 - 1997 - 1997 - 1997 - 1997 - 1997 - 1997 - 1997 - 1997 - 1997 - 1997 - 1997 - 1997 - 1997 - 1997 - 1997 - 1997 - 1997 - 1997 - 1997 - 1997 - 1997 - 1997 - 1997 - 1997 - 1997 - 1997 - 1997 - 1997 - 1997 - 1997 - 1997 - 1997 - 1997 - 1997 - 1997 - 1997 - 1997 - 1997 - 1997 - 1997 - 1997 - 1997 - 1997 - 1997 - 1997 - 1997 - 1997 - 1997 - 1997 -	Town, Landscape	✓	Google Map		$\checkmark$	√
-	UnrealZoo	●₩▲₩ 11#A▲ ©91##±	Room, Building, Town, Landscape	$\checkmark$	UE 4/5		√	$\checkmark$

122 123 124

## 2 RELATED WORKS

125 **Realistic Simulators for Embodied AI.** Realistic simulators are extensively utilized in embodied 126 artificial intelligence due to their appealing benefits, including high-quality rendering, cost-effective 127 ground truth generation, low-cost interaction, and environmental controllability. They are crucial for 128 training and testing AI agents to handle increasingly complex tasks. Notable realistic 3D simulators 129 have been created for specific applications, such as indoor navigation (Kolve et al., 2017; Puig et al., 130 2018; Xia et al., 2018; Wu et al., 2018), robot manipulation (Yu et al., 2020; Ehsani et al., 2021; 131 Chen et al., 2024), and autonomous driving (Gaidon et al., 2016; Shah et al., 2018; Dosovitskiy et al., 2017). Recent advances in computer graphics have spurred interest in developing general-132 purpose virtual worlds with photo-realistic rendering, allowing agents to collect high-fidelity data 133 and learn skills applicable across various tasks and scenes. ThreeDWorlds (TDW) (Gan et al., 2021) 134 and LEGENT (Cheng et al., 2024) are notable simulators that offer photo-realistic, multi-modal 135 platforms, based on Unity, for interactive physical simulation. However, their built-in scenes and 136 playable entities are somewhat limited. Additionally, the performance of the simulator decreases 137 significantly in large outdoor environments, a typical weakness of Unity. V-IRL (Yang et al., 2024) 138 is a recent approach that leverages Google Maps' API to simulate agents with real-world street 139 view images, significantly reducing the gap between virtual and real-world settings. However, since 140 V-IRL is inherently composed of static images, it lacks the capability to simulate the dynamics of the 141 physical worlds for agent-object interactions. Recently, the community has also begun to explore 142 dynamic environments with social interactions and unexpected events. However, existing solutions like Habitat 3.0 (Puig et al., 2024) focus on a limited number of agent interactions in indoor scenes, 143 while HAZARD (Zhou et al., 2024b) addresses only single-agent simulations in dynamic scenarios 144 like fires, floods, and winds. In contrast, UnrealZoo offers a comprehensive collection of scenes 145 that feature dynamic situations and diverse playable entities for embodied AI. With advancements 146 in Unreal Engine and optimized UnrealCV, our environment achieves real-time performance in 147 large-scale scenes with multiple agents (around 10) and photo-realistic rendering. A comprehensive 148 comparison across the related photo-realistic simulators is shown in Table 1. 149

Embodied Vision Agents. Embodied vision agents, which perceive and interact with their envi-150 ronments through vision, are a key focus in artificial intelligence research. These agents perform 151 tasks like navigation (Zhu et al., 2017; Gupta et al., 2017; Yokoyama et al., 2024; Long et al., 2024), 152 active object tracking (Luo et al., 2018; Zhong et al., 2019; 2021; 2023; 2024), and other interactive 153 tasks (Chaplot et al., 2020; Weihs et al., 2021; Ci et al., 2023; Wang et al., 2023), mimicking human 154 behavior. Their development involves various methods, including state representation learning (Ya-155 dav et al., 2023; Yuan et al., 2022; Gadre et al., 2022; Yang et al., 2023), reinforcement learning 156 (RL) (Schulman et al., 2017; Xu et al., 2024; Ma et al., 2024), and large vision-language models 157 (VLMs) (Zhang et al., 2024; Zhou et al., 2024a). Despite significant progress, challenges remain. RL 158 methods often require extensive trial-and-error interactions and computational resources for training, 159 and they usually struggle to generalize to new environments. Conversely, VLM-based methods excel at interpreting language instructions and images but may lack the fine-grained control and adaptability 160 necessary for real-time interactions. The computational demands and time needed for inference with 161 such large models are critical, especially in dynamic scenes. Moreover, previous simulators mainly

**Playable Entities** 

162

**Scene Assets** 





172

173 174

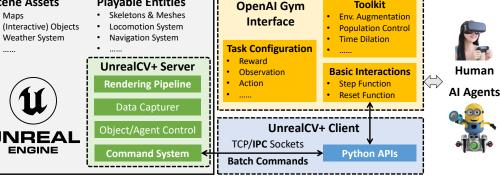
175

176

177

178

179



Toolkit

Figure 2: The detailed architecture of UnrealZoo. The Gray box indicates the UE binary, collecting the scenes and playable entities. The UnrealCV+ Server is built in the binary as a plugin. We have bolded the names of the optimized or new modules in UnrealCV+ Server and Client. For agent-environment interaction, we provide OpenAI Gym Interface, which has been widely used in the community. Our gym interface supports customizing the task in a configuration file and contains a toolkit with a set of gym wrappers for environment augmentation, population control, etc.

180 181

182 183

focus on indoor rooms or urban roads, which mask the potential challenges to the embodied agents when deploying in open worlds, e.g., unstructured terrain, dynamic changing factors, inference costs of the perception-control loop, and social interactions with other agents. Therefore, it is required to benchmark agents in large-scale, photo-realistic open worlds, taking into account various real-world challenges in the virtual worlds. In this work, we collect a subset of environments from UnrealZoo and benchmark embodied visual navigation and tracking agents, to emphasize the weakness of the existing methods.

188 189 190

185

187

#### **UNREALZOO** 3

191 192

193 UnrealZoo is a collection of photo-realistic, interactive open-world environments with diverse 194 embodied characters, built on Unreal Engine and UnrealCV (Qiu et al., 2017). The environments are sourced from the Unreal Engine Marketplace<sup>3</sup>, which shares 3D resources from artists, and were 195 196 accumulated over two years at a cost exceeding 10,000. UnrealZoo features a diverse array of scenes with varying sizes and styles. Among them, the largest scene, i.e., Medieval Nature Environment, 197 covers more than  $16km^2$  areas. The environments also include a wide range of embodiment, such 198 as human avatars, vehicles, drones, animals, and virtual cameras, all of which can interact with the 199 environment and equipped with ego-centric sensing systems. We offer easy-to-use Python APIs 200 based on UnrealCV to facilitate interaction between Python programs and the game engine. Note that 201 UnrealCV is optimized for rendering and communication, particularly in large-scale and multi-agent 202 scenarios, namely UnrealCV+. Additionally, we provide OpenAI Gym interfaces to standardize agent-203 environment interactions. The gym-like interface also contains a set of toolkits, e.g., environment 204 augmentation, population control, time dilation, and JSON-style task configurations to help the user 205 customize the environments for various tasks with minimal effort. The project website includes the 206 details of the collected contents, and documents about tutorials, Python APIs, and the gym interface.

207 208

209

3.1 SCENE COLLECTION

210 UnrealCV Zoo contains 100 scenes based on Unreal Engine 4 and 5. We select the scene based on 211 the public reviews in the marketplace and the difference to the collected scenes, aiming at covering 212 a wide range of styles from realistic to fictional, ensuring diversity. We provide an overview of the 213 environments in the scene gallery.

<sup>&</sup>lt;sup>3</sup>https://www.unrealengine.com/marketplace

We have tagged the collected scenes with a number of feature labels allowing researchers to select appropriate scenes for testing or training based on the tags associated with each scene. Our tags cover the following aspects:

219 220

221

222

224

225

226

227 228

229

230

231

233

234

235

237

238

239

240

- Scene Categories: We categorize scenes into three main types: interior, exterior, and both. The interiors include private houses, museums, supermarkets, train stations, factories, gyms, and caves. The exteriors include various outdoor terrains such as ruins, islands, plazas, neighborhoods, and mountains. Additionally, there are 25 scenes that feature both interior and exterior features, requiring enhanced spatial reasoning to comprehend their structure.
- **Spatial Structure**: We also tag the spatial structure of the scenes, including multi-floor, topological, flat, steep, etc. Such categorization is vital for benchmarking embodied agents, where the agent's performance is greatly impacted by the geometric structures.
- **Dynamics**: Environments featuring significant weather and animation change that create random dynamic lighting variations, visual obstructions, and effects such as sandstorms, snowfall, and thunderstorms, enhancing the environment's interference with visual tasks. Besides, we also label the environments with *interactive objects* where agents can interact with objects, e.g., open a door. These dynamics are essential for the open world.
- **Scale**: Each scene is labeled by the scale, such as small (room-level), medium (building-level), and large (city-level or landscape-level). Extra-large maps with delicate buildings, terrain, and illumination, are available for complex, long-term tasks such as rescues, which require extensive environments and high exploration needs.
- **Style**: The scenes may also reflect different cultural backgrounds, such as *Asian Temple*, *Western Church*, *Middle East Street*, or *Modern City*, *Science Fiction*. Identifying cultural styles will help us build a new data set to benchmark how social agents adapt to diverse cultures and social norms.

After categorizing the scenes, we integrate UnrealCV+ into the UE project (Refer to Section 3.3) and add the controllable player assets (Refer to Section 3.2) to each scene. Due to licensing restrictions, content purchased from the marketplace cannot be open-source, so we will package the projects into an executable binary for sharing with the community. These executable binaries will be compatible with various operating systems, including Windows and Linux, allowing users to download and run them via the Python interface without needing any knowledge of Unreal Engine, which is primarily built on C++ and Blueprint.

248 249

# 3.2 PLAYABLE ENTITIES

UnrealZoo includes seven types of entities: humans, animals, cars, motorbikes, drones, mobile robots, and flying cameras (See Figure 1). Specifically, it comprises 19 human entities, 27 animal entities, 3 cars, 14 quadruped robots, 3 motorcycles, and 1 quadcopter drone. This diversity, with varying affordances like action space and viewpoint, allows us to explore new challenges in embodied AI, such as cross-embodiment generalization and heterogeneous multi-agent interactions.

Each entity includes a skeleton with appropriate meshes and textures, a local motion system, and
 a navigation system. We offer a set of callable functions for each entity, enabling users to modify
 attributes like size, appearance, and camera positions, as well as control movements. Each entity can
 switch between different textures and appearances via UnrealCV API, enhancing visual diversity



Figure 3: The first-person view images (Top) while playing different entities and motions across various scenes.

264

270

296

		Image C	Capture		Mul	ti-agent Intera	iction
	Color	Obj. Mask	Suf.	NorDepth	N=2	N=6	N=10
UnrealCV	74	70	109	52	35	13	8
UnrealCV+	83(† 12%)	154(† 120%)	131(† 20%)	97(† 86%)	54(† 54%)	$25(\uparrow 92\%)$	16(† 100%

Table 2: Comparison of FPS in Unreal Engine 4.27 with UnrealCV and UnrealCV+.

and adaptability for various scenarios. Each entity is equipped with an ego-centric camera, allowing
researchers to capture various types of image data such as RGB, depth, surface normal, and instancelevel segmentation from the agent's ego-centric view. Figure 3 shows examples of the captured
first-person view and third-person view images of different entities with varying locomotion. For
multi-agent interaction, the population of the entities in a scene can be easily adjusted using the
spawn or destroy functions.

The locomotion system is built on Smart Locomotion, a well-designed and smooth locomotion system. It contains a number of high-quality animations that enable the agent to interact with the scene, such as opening and closing doors, crouching under obstacles, jumping over obstacles, climbing onto a platform, and simulating injury or death. With the locomotion system, we can explore the agent's ability to reason, plan, and interact in large-scale complex 3D scenes in advance, ignoring learning skills for low-level action control that requires high-fidelity physical simulation.

The navigation system is built on NavMesh allowing agents to autonomously navigate with the builtin AI controller in the Unreal Engine. This includes path-finding and obstacle-avoidance capabilities, ensuring smooth and realistic movement throughout diverse terrains and structures. For urban-style maps, we segment the roads to distinguish between pedestrian and vehicle pathways. When agents use the navigation system for autonomous control, they will navigate the shortest path based on the priority of the different areas. For example, pedestrians and animals will prioritize walking on sidewalks, while vehicles and motorcycles will prioritize driving on roadways. An example of the navigation area is shown in Figure 9.

297 3.3 PROGRAMMING INTERFACE298

We provide UnrealCV+ as the basic application programming interface (API) on Python to capture data and control the entities and scenes, and provide an OpenAI Gym interface for general agentenvironment interactions. The architectures of the programming interfaces are shown in Figure 2.

302 UnrealCV+ is our modification version of the UnrealCV (Qiu et al., 2017) for high-throughput 303 interactions. As the original version of UrnealCV primarily focuses on data generation, the frame rates 304 per second (FPS) are not optimized for real-time interactions. We optimize the rendering pipelines in UnrealCV Server and the communication protocols between UnrealCV Server and Client to 305 improve the FPS. Specifically, we enable parallel processing while rendering object masks and depth 306 images, which can significantly improve the FPS in large-scale scenes. For multi-agent interactions, 307 we further introduce the batch commands protocol. In this protocol, the client can simultaneously 308 send a batch of commands to the server, which can process all the received commands and return a 309 batch of results. In this way, we can reduce the time spent on server-client communication. Since 310 reinforcement learning requires an extensive number of trial-and-error interactions for training, often 311 running multiple environments on a computer, we additionally introduce Inter-process communication 312 (IPC) sockets instead of the TCP sockets to improve the stability of the server-client communication 313 under high loads. We benchmark the FPS performance in Table 2. To enhance user-friendliness, we 314 have developed high-level Python APIs that are built upon the command systems of UnrealCV. These 315 APIs encapsulate all the request commands and their corresponding data decoders into a callable Python function. This approach significantly simplifies the process for beginners, allowing them to 316 interact with and customize the environment using UnrealCV+. 317

OpenAI Gym Interface is used to define the tasks and standardize the agent-environment interaction,
 following Gym-UnrealCV. Even though there are a lot of tasks for agents, they usually share common
 interaction protocols, i.e., the agent gets observations from the environment and returns actions. The
 main difference across different tasks usually is the reward functions, the modality of the observation,
 and the available actions. Hence, we define the basic interaction functions for general usage and list
 the task-specific configurations, e.g., scene name, and reward function, in a JSON File, as shown in
 Figure 11. In this way, when adding new UE scenes, the users only need to set the parameters in the

324 JSON files. Moreover, we contain a toolkit with a set of gym wrappers for training and testing the 325 agents, such as environment augmentation that has been in previous work for training generalizable 326 agents (Luo et al., 2018; 2020), population control to adjust the number of agents in the scene, and 327 time dilation to adjust the control frequency in dynamic scenes. In Section 4.3, we demonstrate an 328 example usage of the toolkit to analyze the robustness of social tracking agents to the population of crowds and the impact of the control frequency in such dynamic scenes. We also provide a launch 329 tool to enable the user to run multiple environments with specific GPU IDs within a computer, which 330 is useful for distributed online reinforcement learning. 331

#### 332 333 4 EXPERIMENTS

334 In this section, we use a subset of UnrealZoo to demonstrate the usability of the collected environments. 335 For visual navigation, we select two scenes with complex spatial structures to train and validate 336 the RL-based and VLM-based agents. For active tracking, we select at most 8 scenes as training 337 environments and validate the generalization of the learned policy in another 24 scenes, which are 338 divided into four categories according to the scene types. The results demonstrate the importance of the diversity of the training environments to the cross-domain generalization. For social tracking, we 339 analyze the robustness of the agent in social environments with different control frequencies, using 340 the toolkit provided in the gym to generate crowds with varying populations and control frequencies. 341

### 4.1 VISUAL NAVIGATION

342

344 In-the-wild visual navigation introduces a new level of complexity compared to traditional navigation 345 tasks for indoor scenes or autonomous driving, which often run on structured maps. Differently, we 346 place the agent in open-world environments where it must take a set of locomotions, e.g., running, 347 climbing, jumping, crouching, to go over the various obstacles in unstructured terrains to reach the target object. In this setting, the agent requires advanced scene reasoning and action affordance to 348 make real-time decisions about its path. The emphasis on such complex environments ensures the 349 agent can operate effectively in a broad range of challenging scenarios, moving beyond the constraints 350 of traditional navigation frameworks. The details of the task setting are introduced in Appendix B.1. 351

Evaluation Metrics. We employ two key metrics to evaluate visual navigation agents: 1) Average
 Episode Length (EL), representing the average number of steps per episode over 50 episodes. 2)
 Success Rate (SR), measuring the percentage of episodes the agent successfully navigates to the target
 object out of 50 total episodes, which represents the navigation capability in the wild environment.

356 **Baselines for Navigation.** We build simple baselines to demonstrate the applicability of our envi-357 ronments for training reinforcement learning agents and benchmark the agents based on pre-trained 358 large models. 1) Online RL: We trained the RL-based navigation agents separately in the Roof and Factory environments using a distributed online reinforcement learning (RL) approach, e.g. 359 A3C (Mnih et al., 2016). The training curve is shown in Figure 15. The model takes the first-person 360 view segmentation mask and the relative position between the agent and target as input, and outputs 361 direct control signals (from the predefined action space) to navigate. This setup allows the agent to 362 learn and optimize navigation strategies during continuous interaction with the environment. Please 363 refer to Appendix C.1 for the implementation details. 2) GPT-40: We employ the GPT-40 model to 364 take action, leveraging its powerful multi-modal reasoning capabilities. The model takes first-person view images and the relative position between the agent and the fixed target as input. The GPT-40 366 model follows our prompt template (See Table 13) as guidance, reasoning appropriate actions from 367 the predefined control space to guide the agent toward the target. 3) Human: We also have a human 368 player control the agent using a keyboard, similar to a first-person video game. The player navigates the agent from a random starting point to a fixed target, making decisions based on visual observations 369 from the shared control space. 370

**Results.** In Table 3, we report the performances of different methods in two unstructured scenes.
The RL-based agent performs moderately well, achieving better results in the simpler IndustrialArea
environment compared to the Roof environment, where the target object is located on different levels
of stairs. The agent based on GPT-40 struggles in both scenarios. This infers that the GPT-40 performs
poorly in complex 3D scene reasoning. As a reference, the human player completes both tasks with
the fewest steps and a 1.00 success rate, underscoring the significant gap between current embodied
AI agents and human performance, indicating substantial room for improvement to navigate in such
complex, open-world environments.

381 382

389 390

391



Figure 4: An exemplar sequence from the RL-based agent in the Roof.

#### 4.2 ACTIVE VISUAL TRACKING

392 We evaluate the generalization of the tracking 393 agents across four environment categories: Inte-394 rior Scenes, Palaces, Wilds, and Modern Scenes. 395 Each category contains 4 individual environments, 396 as shown in Figure 8. We aim to capture a broad 397 range of features in our environment collection by 398 selecting four distinct and representative scenes 399 from each category, ensuring a comprehensive eval-

Table 3: The results (EL/SR) of in-the-wild visual navigation in two unstructured terrains.

Methods	Roof	IndustrialArea
Online RL	1660/0.32	261/0.52
GPT-40	2000/0.00	369/0.20
Human	515/1.00	158/1.00

uation of the agents' capabilities. The details of the tasks are introduced in Appendix B.2. We
 analyzed the effectiveness of the diversity of the training data by collecting demonstrations with
 different numbers of training environments.

Evaluation Metrics. Our evaluation employs three key metrics: (1) Average Episodic Return (ER),
 which calculates the mean episodic return over 50 episodes, providing insights into overall tracking
 performance; (2) Average Episode Length (EL), representing the average number of steps per episode,
 which reflects long-term tracking effectiveness; and (3) Success Rate (SR), measuring the percentage
 of episodes that complete 500 steps out of 50 total episodes.

408 **Baselines for Active Tracking.** For the *RL-based agents*, we extend from the official implementation 409 settings from the recent offline RL method (Zhong et al., 2024), collecting offline datasets and 410 employing the original network architecture. To demonstrate the impact of data diversity on tracking 411 performance, we collect three sets of offline datasets, each containing 100k steps. The key difference 412 between these datasets is the number of environments used for data collection: one was collected in a single environment (denoted as 1 Env.), another in two environments(denoted as 2 Envs.), and the 413 third in eight distinct environments (denoted as 8 Envs.). The offline training curve of each setting is 414 shown in Figure 14. The environment distribution of each dataset setting is shown in Figure 10. It is 415 worth noting that FlexibleRoom, one of the environments used for data collection, is a unique abstract 416 environment, with all objects represented as geometric shapes covered by randomized patterns. This 417 distinctive setup contrasts with the more realistic and diverse environments in the collection, offering 418 a unique scenario for testing agent adaptability. For the VLM-based agents, we utilize the latest large 419 models GPT-40 to directly generate actions based on observed images for tracking a target person. To 420 ensure smooth and precise transitions, we designed a system prompt that helps the model understand 421 the task while standardizing the output format to align with predefined action settings. This prompt 422 ensures the model produces actions coherent with the task's requirements. Specifically, GPT-40 is tasked with generating concrete action decisions from a predefined instruction space: moving 423 forward, moving backward, turning left, turning right, or maintaining the current position. Once an 424 instruction is generated, we map it to corresponding linear and angular velocities to update the agent's 425 movement in the environment. It is important to note that while the system prompt can use raw image 426 observations as input, our experience shows poor alignment performance and significant time delays, 427 which pose challenges for real-time tracking. The full system prompt and mapping relationship are 428 provided in Appendix C.2. 429

Result Analysis. We first evaluate the performance of agents trained with offline datasets collected
 from varying numbers of environments (1 Env., 2 Envs., 8 Envs.) across 16 distinct environments.
 We list the detailed evaluation results across the entire 16 environments in Table 11. To better visualize

432 the performance change of different training settings within various scene categories, we calculate 433 the average success rate (SR) of each agent in four categories, the results are shown in Figure 5. 434 The results reveal a clear trend: as the number of environments used for training increases, 435 agent long-term tracking performance generally improves across all categories. In the Wilds, a 436 significant increase in success rate is observed with the 8 Envs. dataset, which involves the highest diversity of environments. This demonstrates that diverse environmental exposure plays a crucial role 437 in improving the agent's generalization capabilities in more complex, open-world environments. The 438 lower success rate in the 1 Env. dataset highlights the limitations of training solely in abstract settings 439 like the FlexibleRoom. Similarly, in the Palace, the success rate improves notably from 1 Env. to 8 440 Envs., suggesting that training with a broader range of environments helps the agent better adapt to 441 intricate spatial structures typical of Palace-like maze environments. 442

443 444

#### 4.3 SOCIAL TRACKING

445 We further evaluate the tracking agents in a so-446 cial tracking setting, where the agent needs to 447 follow the target in crowds. Such a setting con-448 tains varying high-dynamics objects with sim-449 ilar appearances. We can directly apply the 450 toolkit provided in the Gym interface to extend 451 the DowntownWest environment used for active 452 tracking to this setting.

453 Robustness to Active Distractions. A key chal-454 lenge in active visual tracking tasks is managing 455 active distractions, a critical issue for real-world 456 deployment in crowds. Thus, we conducted an 457 experiment in the DowntownWest environment 458 and generated crowds with varying numbers of 459 human characters as distractors notated as 4D, 460 8D, and 10D. We compared the performance 461 of the offline RL method, trained under three dataset configurations (1 Env., 2 Envs., 8 Envs.), 462 against the VLM-based method, evaluating the 463 agents' ability to maintain robust tracking un-464 der these different levels of active distractions. 465 The results in Table 5 show clear performance 466 differences between the offline RL methods (1 467 Env., 2 Envs., 8 Envs.) and the GPT-40 model in

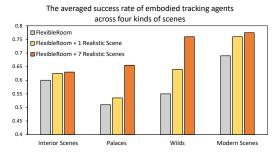


Figure 5: Average success rate of agents across four environment categories: Compact Interior, Wildscape Realm, Palace Maze, and Lifelike Urbanity, evaluated under three offline dataset settings (1 Env, 2 Envs., 8 Envs.). The results show the generalization capability improves significantly as more diverse environments are included in the dataset. However, environments with complex spatial structures, such as Compact Interior and Palace Maze, exhibit lower success rates, highlighting challenges in obstacle avoidance and navigation.

468 handling active distractions. As the number of distractors increases, the offline RL methods maintain 469 relatively stable success rates (SR), with the highest performance seen in the 8 Envs. setting, which 470 achieves an SR of 0.8 in the 4D condition and remains robust with slight declines in the 8D and 10D conditions (0.72 and 0.68, respectively). This suggests that the agent benefits from the richer diversity 471 of training data, enabling it to handle increasingly complex crowd scenarios more effectively. On the 472 other hand, the GPT-40 model consistently struggles with active distractions, showing significantly 473 lower average returns (ER) and success rates across all settings. The model's inability to cope with 474 dynamic, crowded environments is evidenced by its poor performance, particularly in the 10D condi-475 tion where it records a success rate of just 0.1. This highlights a major limitation of the VLM-based 476 method in dynamic environments with active distractions, as it lacks the temporal consistency and 477 real-time adaptabilit required for effective tracking. 478

479 Cross-Embodiment Generalization. We transfer the agent trained for the human character to the
 480 robot dog, which observes the world from a lower perspective. We can see that the results in Table 5
 481 drop, particularly the success rate, indicating that the research community should pay more attention
 482 to the cross-embodiment generalization.

The Impact of Control Frequency. We employ the time dilation wrapper to simulate different control frequencies during deployment. The frequency of the perception-control loop is crucial for handling dynamic environments. As is shown in Table 4, when the rate drops below 10 FPS, performance significantly declines. We observe that higher control frequencies enable RL-based

Table 5: Performance comparison of different methods in the <u>DowntownWest</u> environment with
varying numbers of distractors (4D, 8D, 10D). Each cell presents three metrics from left to right:
Average Episodic Return (ER), Average Episode Length (EL), and Success Rate (SR).

Method	4D	8D	10D
Offline RL 1 Env.	251/450/0.70	201/406/0.58	230/247/0.64
Offline RL 2 Envs.	309/456/0.74	259/424/0.68	258/428/0.68
Offline RL 8 Envs.	245/458/0.80	225/435/0.72	218/444/0.68
Offline RL 8 Envs. (Robot dog)	220/409/0.48	189/386/0.42	143/367/0.40
GPT-4o	-102/264/0.16	-64/270/0.14	-80/240/0.10

agents to perform better in social tracking. These results emphasize the importance of building efficient models for embodied agents, to accomplish tasks in dynamic open worlds.

# 499 4.4 LIMITATION ANALYSIS AND SUMMARY

497

498

The current RL method shows some capacity to learn spatial-501 temporal information and dynamically respond to target move-502 ment in most scenarios, but it struggles with executing advanced actions like bypassing obstacles. In compact Interior cate-504 gories and some special environments such as TerrainDemo, 505 IndustrialArea, and ModularSciFiSeason1, which feature irreg-506 ular landscapes, narrow passageways, and maze-like structures, 507 the agent often collides with casually placed low-level objects. 508 While the agent can track targets, its insufficient to handle 509 unpredictable hindrances, especially in key moments like bypassing corners or tight spaces, which increases the likelihood 510 of failure. This highlights a significant limitation: although 511 the agent can learn and react to its environment, it lacks the 512 higher-level reasoning to anticipate and avoid obstacles effec-513 tively. Advanced behaviors like bypassing obstacles are crucial

Table 4: The impact of control frequency on tracking performance. We evaluate the agent (Offline RL 1 Env.) in the <u>FlexibleRoom</u> environment using the time dilation wrapper to simulate varying control frequencies.

	ER/EL/SR.
3 FPS	184/377/0.34
10 FPS	303/449/0.62
30 FPS	368/482/0.92
w/o Control	275/425/0.74

for improving performance, especially in cluttered environments where basic reactive controls are
 insufficient. Incorporating such reasoning mechanisms would help reduce failure rates, particularly
 in critical scenarios, and improve overall tracking performance.

For the VLM-based method, one key factor contributing to GPT-4o's notably poor performance, especially in comparison to the RL methods, is its susceptibility to time delays. From our experience, this issue becomes particularly evident when the target makes abrupt movements, such as turning around. Due to the API's response lag, the GPT-4o system struggles to track the target in real-time, often losing it before receiving updated instructions. This limitation highlights the difficulty of real-time processing in embodied tracking tasks using models that rely on slower external API communications, underscoring the need for more efficient integration methods for such systems.

525 5 CONCLUSIONS

526 In conclusion, we introduce UnrealZoo which offers a versatile platform for advancing embodied 527 AI research. The diverse, realistic complex environments challenge agents with varying tasks such 528 as visual navigation, active tracking across various environments, and social tracking in crowds. 529 The enhanced UnrealCV+ API supports efficient data collection, customization, and task creation, 530 enabling seamless interaction for both single and multi-agent systems. These features will open 531 up potential applications like multi-agent rescue missions, collaborative searching, and industrial automation, making our platform a valuable tool for pushing the boundaries of embodied AI in 532 real-world scenarios. 533

Limitations. While our proposed environment provides diverse and complex scenarios for visual navigation, tracking, and other visual-based tasks, it currently lacks high-fidelity physical simulation, limiting the agent's ability to interact with objects. The interaction between the agent and tiny objects, such as manipulating objects, is also minimal. Additionally, transferring learned behaviors to different embodied agents poses a challenge, as adapting models to various physical structures and control schemes is not yet seamless. These issues highlight areas for further research to enhance interaction dynamics and improve generalization across diverse agent embodiments.

#### 540 REFERENCES 541

549

551

556

- Devendra Singh Chaplot, Dhiraj Gandhi, Saurabh Gupta, Abhinav Gupta, and Ruslan Salakhutdi-542 nov. Learning to explore using active neural slam. In International Conference on Learning 543 Representations, 2020. URL https://openreview.net/forum?id=HklXn1BKDH. 544
- Yuanpei Chen, Yiran Geng, Fangwei Zhong, Jiaming Ji, Jiechuang Jiang, Zongqing Lu, Hao Dong, 546 and Yaodong Yang. Bi-dexhands: Towards human-level bimanual dexterous manipulation. IEEE 547 Transactions on Pattern Analysis and Machine Intelligence, 46(5):2804–2818, 2024. doi: 10.1109/ 548 TPAMI.2023.3339515.
- Zhili Cheng, Zhitong Wang, Jinyi Hu, Shengding Hu, An Liu, Yuge Tu, Pengkai Li, Lei Shi, 550 Zhiyuan Liu, and Maosong Sun. Legent: Open platform for embodied agents. arXiv preprint arXiv:2404.18243, 2024. 552
- 553 Hai Ci, Mickel Liu, Xuehai Pan, Fangwei Zhong, and Yizhou Wang. Proactive multi-camera 554 collaboration for 3d human pose estimation. In The Eleventh International Conference on Learning 555 Representations, 2023. URL https://openreview.net/forum?id=CPIy9TWFYBG.
- Alexey Dosovitskiy, German Ros, Felipe Codevilla, Antonio Lopez, and Vladlen Koltun. Carla: An open urban driving simulator. In Conference on Robot Learning, pp. 1–16. PMLR, 2017. 558
- 559 Kiana Ehsani, Winson Han, Alvaro Herrasti, Eli VanderBilt, Luca Weihs, Eric Kolve, Aniruddha 560 Kembhavi, and Roozbeh Mottaghi. Manipulathor: A framework for visual object manipulation. 561 In Proceedings of the IEEE/CVF Conference on Computer Vision and Pattern Recognition, pp. 562 4497-4506, 2021.
- 563 Samir Yitzhak Gadre, Kiana Ehsani, Shuran Song, and Roozbeh Mottaghi. Continuous scene 564 representations for embodied ai. In Proceedings of the IEEE/CVF Conference on Computer Vision 565 and Pattern Recognition, pp. 14849–14859, 2022. 566
- 567 Adrien Gaidon, Qiao Wang, Yohann Cabon, and Eleonora Vig. Virtual worlds as proxy for multi-568 object tracking analysis. In Proceedings of the IEEE Conference on Computer Vision and Pattern 569 Recognition, pp. 4340-4349, 2016.
- Chuang Gan, Jeremy Schwartz, Seth Alter, Damian Mrowca, Martin Schrimpf, James Traer, Julian De 571 Freitas, Jonas Kubilius, Abhishek Bhandwaldar, Nick Haber, Megumi Sano, Kuno Kim, Elias 572 Wang, Michael Lingelbach, Aidan Curtis, Kevin Tyler Feigelis, Daniel Bear, Dan Gutfreund, 573 David Daniel Cox, Antonio Torralba, James J. DiCarlo, Joshua B. Tenenbaum, Josh Mcdermott, 574 and Daniel LK Yamins. ThreeDWorld: A platform for interactive multi-modal physical simulation. 575 In Thirty-fifth Conference on Neural Information Processing Systems Datasets and Benchmarks 576 Track, 2021. URL https://openreview.net/forum?id=db1InWAwW2T. 577
- Saurabh Gupta, James Davidson, Sergey Levine, Rahul Sukthankar, and Jitendra Malik. Cognitive 578 mapping and planning for visual navigation. In Proceedings of the IEEE Conference on Computer 579 Vision and Pattern Recognition, pp. 2616–2625, 2017. 580
- 581 Eric Kolve, Roozbeh Mottaghi, Winson Han, Eli VanderBilt, Luca Weihs, Alvaro Herrasti, Matt 582 Deitke, Kiana Ehsani, Daniel Gordon, Yuke Zhu, et al. AI2-THOR: An interactive 3d environment 583 for visual ai. arXiv preprint arXiv:1712.05474, 2017. 584
- Aviral Kumar, Aurick Zhou, George Tucker, and Sergey Levine. Conservative q-learning for offline 585 reinforcement learning. Advances in Neural Information Processing Systems, 33:1179–1191, 2020. 586
- Chengshu Li, Ruohan Zhang, Josiah Wong, Cem Gokmen, Sanjana Srivastava, Roberto Martín-588 Martín, Chen Wang, Gabrael Levine, Michael Lingelbach, Jiankai Sun, et al. Behavior-1k: A 589 benchmark for embodied ai with 1,000 everyday activities and realistic simulation. In Conference 590 on Robot Learning, pp. 80-93. PMLR, 2023.
- Yuxing Long, Wenzhe Cai, Hongcheng Wang, Guanqi Zhan, and Hao Dong. Instructnav: Zero-shot 592 system for generic instruction navigation in unexplored environment. In 8th Annual Conference on Robot Learning, 2024. URL https://openreview.net/forum?id=fCDOfpTCzZ.

- Wenhan Luo, Peng Sun, Fangwei Zhong, Wei Liu, Tong Zhang, and Yizhou Wang. End-to-end active object tracking via reinforcement learning. In *International Conference on Machine Learning*, pp. 3286–3295. PMLR, 2018.
- Wenhan Luo, Peng Sun, Fangwei Zhong, Wei Liu, Tong Zhang, and Yizhou Wang. End-to-end active object tracking and its real-world deployment via reinforcement learning. *IEEE Transactions on Pattern Analysis and Machine Intelligence*, 42(6):1317–1332, 2020. doi: 10.1109/TPAMI.2019. 2899570.
- Guozheng Ma, Lu Li, Sen Zhang, Zixuan Liu, Zhen Wang, Yixin Chen, Li Shen, Xueqian Wang,
   and Dacheng Tao. Revisiting plasticity in visual reinforcement learning: Data, modules and
   training stages. In *The Twelfth International Conference on Learning Representations*, 2024. URL
   https://openreview.net/forum?id=0aRls9YxoL.
- Volodymyr Mnih, Adria Puigdomenech Badia, Mehdi Mirza, Alex Graves, Timothy Lillicrap, Tim
   Harley, David Silver, and Koray Kavukcuoglu. Asynchronous methods for deep reinforcement
   learning. In *International Conference on Machine Learning*, pp. 1928–1937, 2016.
- Kavier Puig, Kevin Ra, Marko Boben, Jiaman Li, Tingwu Wang, Sanja Fidler, and Antonio Torralba.
   Virtualhome: Simulating household activities via programs. In *Proceedings of the IEEE Conference on Computer Vision and Pattern Recognition*, pp. 8494–8502, 2018.
- Kavier Puig, Eric Undersander, Andrew Szot, Mikael Dallaire Cote, Tsung-Yen Yang, Ruslan Partsey, Ruta Desai, Alexander Clegg, Michal Hlavac, So Yeon Min, Vladimír Vondruš, Theophile Gervet, Vincent-Pierre Berges, John M Turner, Oleksandr Maksymets, Zsolt Kira, Mrinal Kalakrishnan, Jitendra Malik, Devendra Singh Chaplot, Unnat Jain, Dhruv Batra, Akshara Rai, and Roozbeh Mottaghi. Habitat 3.0: A co-habitat for humans, avatars, and robots. In *The Twelfth International Conference on Learning Representations*, 2024. URL https://openreview.net/forum? id=4znwzG92CE.
- Weichao Qiu, Fangwei Zhong, Yi Zhang, Siyuan Qiao, Zihao Xiao, Tae Soo Kim, and Yizhou Wang.
   Unrealcv: Virtual worlds for computer vision. In *Proceedings of the 25th ACM International Conference on Multimedia*, pp. 1221–1224, 2017.
- John Schulman, Filip Wolski, Prafulla Dhariwal, Alec Radford, and Oleg Klimov. Proximal policy optimization algorithms. *arXiv preprint arXiv:1707.06347*, 2017.
- Shital Shah, Debadeepta Dey, Chris Lovett, and Ashish Kapoor. Airsim: High-fidelity visual and
   physical simulation for autonomous vehicles. In *Field and Service Robotics*, pp. 621–635, 2018.
- Weiqi Wang, Zihang Zhao, Ziyuan Jiao, Yixin Zhu, Song-Chun Zhu, and Hangxin Liu. Rearrange
   indoor scenes for human-robot co-activity. In 2023 IEEE International Conference on Robotics
   and Automation (ICRA), pp. 11943–11949. IEEE, 2023.
- Luca Weihs, Matt Deitke, Aniruddha Kembhavi, and Roozbeh Mottaghi. Visual room rearrangement. In *Proceedings of the IEEE/CVF Conference on Computer Vision and Pattern Recognition*, pp. 5922–5931, 2021.
- Yi Wu, Yuxin Wu, Georgia Gkioxari, and Yuandong Tian. Building generalizable agents with a realistic and rich 3d environment. *arXiv preprint arXiv:1801.02209*, 2018.
- Fei Xia, Amir R Zamir, Zhiyang He, Alexander Sax, Jitendra Malik, and Silvio Savarese. Gibson env: Real-world perception for embodied agents. In *Proceedings of the IEEE Conference on Computer Vision and Pattern Recognition*, pp. 9068–9079, 2018.
- Guowei Xu, Ruijie Zheng, Yongyuan Liang, Xiyao Wang, Zhecheng Yuan, Tianying Ji, Yu Luo, Xiaoyu Liu, Jiaxin Yuan, Pu Hua, Shuzhen Li, Yanjie Ze, Hal Daumé III, Furong Huang, and Huazhe Xu. Drm: Mastering visual reinforcement learning through dormant ratio minimization. In *The Twelfth International Conference on Learning Representations*, 2024. URL https://openreview.net/forum?id=MSe8YFbhUE.
- Karmesh Yadav, Ram Ramrakhya, Arjun Majumdar, Vincent-Pierre Berges, Sachit Kuhar, Dhruv
   Batra, Alexei Baevski, and Oleksandr Maksymets. Offline visual representation learning for embodied navigation. In *Workshop on Reincarnating Reinforcement Learning at ICLR 2023*, 2023.

- 648 Jihan Yang, Runyu Ding, Ellis Brown, Xiaojuan Qi, and Saining Xie. V-irl: Grounding virtual 649 intelligence in real life. arXiv preprint arXiv:2402.03310, 2024. 650 Jinyu Yang, Mingqi Gao, Zhe Li, Shang Gao, Fangjing Wang, and Feng Zheng. Track anything: 651 Segment anything meets videos. arXiv preprint arXiv:2304.11968, 2023. 652 653 Naoki Yokoyama, Sehoon Ha, Dhruv Batra, Jiuguang Wang, and Bernadette Bucher. Vlfm: Vision-654 language frontier maps for zero-shot semantic navigation. In International Conference on Robotics 655 and Automation (ICRA), 2024. 656 Tianhe Yu, Deirdre Quillen, Zhanpeng He, Ryan Julian, Karol Hausman, Chelsea Finn, and Sergey 657 Levine. Meta-world: A benchmark and evaluation for multi-task and meta reinforcement learning. 658 In Conference on Robot Learning, pp. 1094–1100. PMLR, 2020. 659 660 Zhecheng Yuan, Zhengrong Xue, Bo Yuan, Xueqian Wang, Yi Wu, Yang Gao, and Huazhe Xu. 661 Pre-trained image encoder for generalizable visual reinforcement learning. In Advances in Neural 662 Information Processing Systems, volume 35, pp. 13022–13037, 2022. 663 Jiazhao Zhang, Kunyu Wang, Rongtao Xu, Gengze Zhou, Yicong Hong, Xiaomeng Fang, Qi Wu, 664 Zhizheng Zhang, and Wang He. Navid: Video-based vlm plans the next step for vision-and-665 language navigation. arXiv preprint arXiv:2402.15852, 2024. 666 667 Fangwei Zhong, Peng Sun, Wenhan Luo, Tingyun Yan, and Yizhou Wang. AD-VAT: An asymmetric dueling mechanism for learning visual active tracking. In International Conference on Learning 668 *Representations*, 2019. URL https://openreview.net/forum?id=HkgYmhR9KX. 669 670 Fangwei Zhong, Peng Sun, Wenhan Luo, Tingyun Yan, and Yizhou Wang. Towards distraction-robust 671 active visual tracking. In International Conference on Machine Learning, pp. 12782–12792. 672 PMLR, 2021. 673 Fangwei Zhong, Xiao Bi, Yudi Zhang, Wei Zhang, and Yizhou Wang. Rspt: reconstruct surround-674 ings and predict trajectory for generalizable active object tracking. In Proceedings of the AAAI 675 Conference on Artificial Intelligence, volume 37, pp. 3705–3714, 2023. 676 677 Fangwei Zhong, Kui Wu, Hai Ci, Churan Wang, and Hao Chen. Empowering embodied visual 678 tracking with visual foundation models and offline rl. arXiv preprint arXiv:2404.09857, 2024. 679 Gengze Zhou, Yicong Hong, and Qi Wu. Navgpt: Explicit reasoning in vision-and-language 680 navigation with large language models. In Proceedings of the AAAI Conference on Artificial 681 Intelligence, volume 38, pp. 7641–7649, 2024a. 682 683 Qinhong Zhou, Sunli Chen, Yisong Wang, Haozhe Xu, Weihua Du, Hongxin Zhang, Yilun Du, 684 Joshua B. Tenenbaum, and Chuang Gan. HAZARD challenge: Embodied decision making 685 in dynamically changing environments. In The Twelfth International Conference on Learning Representations, 2024b. URL https://openreview.net/forum?id=n6mLhaBahJ. 686 687 Yuke Zhu, Roozbeh Mottaghi, Eric Kolve, Joseph J. Lim, Abhinav Gupta, Li Fei-Fei, and Ali 688 Farhadi. Target-driven visual navigation in indoor scenes using deep reinforcement learning. In 689 International Conference on Robotics and Automation (ICRA), 2017. 690 691 692 693 694 696 697 699
- 700

# 702 A UE ENVIRONMENTS

#### A.1 COMPARISON WITH OTHER SIMULATORS

To better explain Table 1, we list the description of each symbol about the scene types and playable entities in Table 6. Since photorealism mainly relies on the engine used, we visualize the snapshots rendered by different engines in Figure 6. Note that Google Maps are images captured in the real world, but can not simulate the dynamic of the scenes and interactions between objects. By utilizing advanced rendering and physics engines, Unreal Engine simulates large-scale photorealistic environments that are not only visually appealing but also capable of complex interactions between agents and objects. So we choose to build environments on Unreal Engine.

Symbol	Description
<b>_</b>	Scenes with indoor furnishings
A	Scenes with outdoor roads
	Natural landscapes with trees of varying heights and grasslands
<b>A</b>	Buildings with castle-style architecture
1	Realistic construction site scenes with a variety of construction tools and equipment
	Realistic factory scenes with internal roads and factory facilities
	Scenes with residential community settings
Δ	Scenes featuring temple architecture with stairs, lofts, and shrines
Operation	Sports venue scenes
<u> </u>	Common urban public transportation station scenes
÷	Hospital interior scenes with detailed elements
L Coul	High-fidelity urban environments
2	Scenes with a desert and seaside landscape style
	Human agents with detailed features such as hair textures, clothing, and actions
ė	Mobile robot
<del>()</del>	Driveable car
*	Animal agents, including common animal species such as cats, dogs, lions, tigers, etc
تعنی	Driveable motorbike
$\mathcal{X}$	Drones
	Virtual camera that has no physical entity and is movable

#### Table 6: The description of symbols used in Table 1.



Google Map

Unreal Engine 4

Unreal Engine 5

Figure 6: Comparison of the visual realism of different engines: we show the snapshots captured
from different engines to compare the photo-realism of different environments for an intuitive feeling.
Note that Google Maps capture and reconstruct the images from the real world, but can not simulate
the dynamic of the scenes and interactions between agents and objects.

756 HIR 귀구 758 759 760 761 762 763 764 765 766 Roof Factory 767 768 Figure 7: Two photo-realistic environments used for visual navigation. 769 770

771 772

#### A.2 ENVIRONMENTS USED IN VISUAL NAVIGATION

We carefully selected two photo-realistic environments (Roof and Factory) for training and evaluating 773 navigation in the wild, shown in Figure 7. The Roof environment features multiple levels connected 774 by staircases and large pipelines scattered on the ground, providing an ideal setting for the agent 775 to learn complex action combinations for transitioning between levels, such as jumping, climbing, 776 and navigating around obstacles. The Factory environment, on the other hand, is characterized by 777 compact boxes and narrow pathways, challenging the agent to determine the appropriate moments to 778 jump over obstacles or crouch to navigate under them. These two environments offer diverse spatial 779 structures, enabling agents to develop an understanding of multi-level transitions and precise obstacle 780 avoidance.

781 782

783

#### A.3 ENVIRONMENTS USED IN ACTIVE VISUAL TRACKING

784 For training agents via offline reinforcement learning, we selected 8 distinct environments to collect 785 demonstrations, as is shown in Figure 10. To comprehensively evaluate the generalization of the active visual tracking agents, we selected 16 distinct environments, categorized into Interior Scenes, 786 Palaces, Wilds, and Modern Scenes. Each category presents unique challenges: 1) Interior Scenes 787 feature complex indoor structures with frequent obstacles; 2) **Palaces** include multi-level structures 788 and narrow pathways; 3) Wilds encompass irregular terrain and varying illumination; 4) Modern 789 **Scenes** offer high-fidelity, real-world scenarios with modern buildings and objects. These diverse 790 environments facilitate a thorough assessment of the agent's generalization capabilities across varying 791 complexities. The snapshot of each environment is shown in Figure 8. 792

# 793 A.4 NAVIGATION MESH

Pased on NavMesh, we build an internal navigation system, allowing agents to autonomously navigate with the built-in AI controller in the Unreal Engine. This includes path-finding and obstacleavoidance capabilities, ensuring smooth and realistic movement throughout diverse terrains and structures. Moreover, in our City style map, we manually construct road segmentation, we manually segment the roads to distinguish between pedestrian and vehicle pathways. When agents use the navigation system for autonomous control, they will navigate the shortest path based on the priority of the different areas. Figure 9 shows an example of the rendered semantic segmentation for NavMesh in an urban city.

803 804

805

## B EXEMPLAR TASKS

#### 806 B.1 VISUAL NAVIGATION

807


In this task, the agent is initialized at a random location in the environment at the beginning of each episode, while the target object's location and category remain fixed throughout. The agent must rely on its first-person view observations and the relative spatial position of the target as input. The 

Figure 8: The snapshots of 16 environments used for testing active visual tracking agents. The text on the left indicates the category corresponding to that line of environment.



Figure 9: An example of the NavMesh with semantic segmentation. The human character will prioritize using the pink area for pedestrian navigation tasks, while the vehicles will use the blue area.

ultimate objective is to locate the target object within 2000 steps. Success is defined by the agent
reducing the relative distance to less than 3 meters and aligning its orientation such that the relative
rotation between the target and the agent is smaller than 30 degrees (in the front of the agent). This
setup challenges the agent to optimize its movements and decision-making while adapting to the
randomized starting conditions and dynamic environment. All methods in the task share the same
discrete action space to control the movement, consisting of moving forward (+1 meter/s), moving
backward (-1 meter/s), turning left (-15 degrees/s), turning right (+15 degrees/s), jumping (two

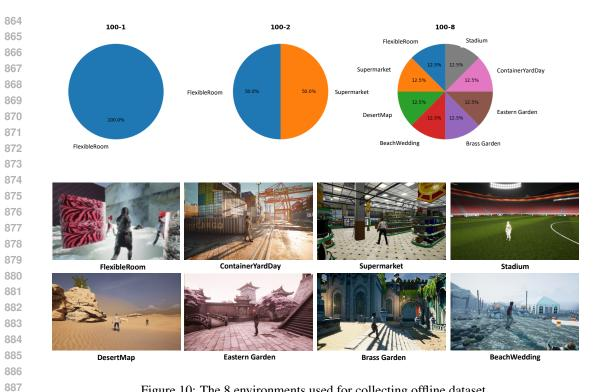


Figure 10: The 8 environments used for collecting offline dataset.

continuous jumping actions trigger the climbing action), crouching, and holding position. This action space enables the agent to navigate and interact with complex 3D environments, making strategic decisions in real-time to reach the target object efficiently. The step reward for the agent is defined as:

$$r(t) = \tanh\left(\frac{dis2target(t-1) - dis2target(t)}{max(dis2target(t-1), 300)} - \frac{|Ori|}{90^{\circ}}\right)$$
(1)

where dis2target(t) is the Euclidean distance between the agent and the target at a given timestep t and |Ori| is the absolute orientation error (in degrees) between the agent's current heading and the direction toward the target, normalized by  $90^{\circ}$ 

#### B.2 ACTIVE VISUAL TRACKING

901 Referring to previous works (Zhong et al., 2024), we use human characters as an agent player and a continuous action space for agents. The action space contains two variables: the angular velocity and 902 the linear velocity. Angular velocity varies between  $-30^{\circ}/s$  and  $30^{\circ}/s$ , while linear velocity ranges 903 from -1 m/s to 1 m/s. In the agent-centric coordinate system, the reward function is defined as: 904

$$r = 1 - \frac{|\rho - \rho^*|}{\rho_{max}} - \frac{|\theta - \theta^*|}{\theta_{max}}$$
(2)

907 where  $(\rho, \theta)$  denotes the current target position relative to the tracker,  $(\rho^*, \theta^*) = (2.5m, 0)$  represents 908 the expected target position, i.e., the target should be 2.5m in front of the tracker. The error 909 is normalized by the field of the view ( $\rho_{max}, \theta_{max}$ ). During execution, an episode ends with a 910 maximum length of 500 steps, applying the appropriate termination conditions. In the experiment, 911 we adopt the original neural network structure and parameters, as listed in Table 9 and 10. 912

913

888 889

890

891

892 893

894 895

896

897

898 899

900

905 906

#### **B.3** TASK CONFIGURATION IN A JSON FILE 914

915 We provide an example of the task configuration JSON file in Figure 11. Using the JSON file, we can easily set the configuration of the binary, the continuous and discrete action space for each agent, 916 the placement of the binding camera, choose the area to reset, and other hyper-parameters about the 917 environments.

A Json File for Task Configuration
"env_name": env_name,
"env_bin":path-to-binary,
<pre>"env_map": map_name, "env_bin_win": path-to-binary(for windows),</pre>
"third_cam": {"cam_id": 0,"pitch": -90,"yaw": 0,"roll": 0,"height_top_view":
1460.0,"fov": 90},
"height": 460.0, "interval": 1000,
"agents": {
"player": {
"name": ["BP_Character_923"], "cam_id": [3],
"class_name": ["bp_character_C"],
"internal_nav": true,
"scale": [1,1,1], "relative_location": [20,0,0],
"relative_rotation": [ 0,0,0],
"head_action_continuous": {"high": [15,15,15], "low": [-15,-15,-15]},
"head_action": [ [0,0,0],[0,30,0],[0,-30,0]],
<pre>"animation_action": ["stand","jump","crouch"], "move_action": [</pre>
[angular, velocity]
], "move action continuous": {"high": [30,100],"low": [-30,-100]}
},
"animal": {     "name": ["BP_animal_2"],
"cam_id": [1],
"class_name": ["BP_animal_C"],
"internal_nav": true, "scale": [1,1,1],
"relative_location": [20,0,0],
"relative_rotation": [0,0,0],
"move_action": [ [angular, velocity]
[angular, verocity]
],
<pre>"move_action_continuous": { "high": [30,100],"low": [-30,-100]} },</pre>
"drone": {
"name": ["BP_Drone01_2"],
<pre>"cam_id": [2], "class_name": ["BP_drone01_C"],</pre>
"internal_nav": false,
"scale": [ 0.1,0.1,0.1],
<pre>"relative_location": [0,0,0],     "relative_rotation": [0,0,0],</pre>
"move_action": [
[angular, velocity]
], "move_action_continuous": {"high": [1,1,1,1],"low": [-1,-1,-1]}
}
},
"safe_start": [ [x,y,z],
],
<pre>"reset_area": [x_min,x_maxin,y_min,y_max,z_min,z_max], "random_init": false,</pre>
"random_init": faise, "env": {"interactive_door": []},
"obj_num": 466,
"size": 192555.0,
"area": 9900.0, "bbox": [110.0, 90.0,19.45]

Figure 11: An example of the task configuration file in JSON format.

B.4 COLLECTING DEMONSTRATION FOR ACTIVE VISUAL TRACKING

971 To demonstrate the flexibility of the environment, we use state-based expert policy and the multi-level perturbation strategy (Zhong et al., 2024) to automatically generate various imperfect demonstrations

972 as the offline dataset. For active visual tracking, we employ three distinct datasets for training agents 973 via offline reinforcement learning (Offline RL) algorithms, referred to as 1 Env., 2 Envs., and 8 Envs. 974 The detailed composition of each dataset is depicted in Figure 10. For the 1 Env. dataset, we use only 975 the FlexibleRoom, an abstract environment enriched with diverse augmentation factors, to gather 976 100k steps of trajectory data. For 2 Envs., we collect 50k step trajectories from FlexibleRoom and an additional 50k steps from the Supermarket environment. The 8 Envs. dataset involves eight different 977 environments, with 12.5k steps collected from each. Therefore, the total amount of data in the three 978 datasets is the same (100k) to ensure the fairness of the comparison. These dataset configurations 979 aim to highlight the critical role of environment diversity in enhancing the generalization capabilities 980 of embodied AI agents. 981

982 983

984

985 986

998

999

1007 1008 1009

#### С **IMPLEMENTATION DETAILS OF AGENTS**

C.1 RL-BASED AGENTS

Learning to navigate with online reinforcement learning. For navigation, we construct an RL-987 based end-to-end model, using A3C (Mnih et al., 2016) to accelerate online reinforcement learning 988 in a distributed manner. The model's structure is as follows: a mask encoder extracts spatial visual 989 features from the segmentation mask, which are then passed to a temporal encoder to capture latent 990 temporal information. Finally, the spatiotemporal features, concatenated with the target's relative 991 spatial position, are fed into the actor-critic network to optimize the actor layer for action prediction. 992 The detailed network structure and parameters used in the experiment are listed in Table 7 and 8. 993 Here, we provide the training curves in *Roof* and *Factory* environments, depicted in Figure 15. In the Factory, we set the number of workers to 4, while in the Roof, the number of workers is set to 6. 994 It can be observed that, for Online RL, the number of workers and the complexity of environments 995 have a significant impact on training efficiency. Looking forward, we anticipate that offline-based 996 algorithms can effectively address the challenges of training efficiency and generalization. 997

Table 7: Details the neural network structure of RL-based agent for navigation task, where  $5 \times 5 - 32S1$ means 32 filters of size  $5 \times 5$  and stride 1, FC256 indicates the fully connected layer with output 1000 dimension 256, and LSTM128 indicates that all the sizes in the LSTM unit are 128. 1001

1002	Module				Mask Ei	ncoder			
1003	Layer#	CNN	Pool	CNN	Pool	CNN	Pool	CNN	Pool
1004 1005	Parameters	5×5-32S1	2-S2	5×5-32S1	2-S2	4×4-64 <i>S</i> 1	2-S2	3×3-64 <i>S</i> 1	2-S2
1005	Module	Temporal H	Encoder		Actor			Critic	
1007	Layer#	FC	LSTM		FC			FC	
1008	Parameters	256	128		2			2	

1010 Table 8: The experiment setting and hyper-parameters used for training the RL-based navigation 1011 agent.

Name	Value	Name	Value
Learning Rate	1e-4	LSTM update step	20
workers (Roof)	6	LSTM Input Dimension	256
workers (Factory)	4	LSTM Output Dimension	128
Position Input Dimension	2	LSTM Hidden Layer size	1

1019 Learning to track with offline reinforcement learning. For the tracking task, we adopt an offline 1020 reinforcement learning (Offline RL) approach to enhance training efficiency and improve the agent's 1021 generalization to unknown environments. Specifically, we build an end-to-end model trained using offline data and the conservative Q-learning (CQL) strategy (Kumar et al., 2020). We adopt the same 1023 model structure from the latest visual tracking agent (Zhong et al., 2024), consisting of a Mask Encoder, a Temporal Encoder, and an Actor-Critic network. Detailed model structures and training 1024 parameters are summarized in Table 9 and 10. Additionally, we provide the model's loss curves 1025 under different dataset setups, as shown in Figure 14. The model achieves near-convergence within

two hours across all dataset setups. To ensure the loss curves stabilize fully, we continued training for
an additional three hours, during which no significant further decrease in the loss was observed. A
comprehensive evaluation of the model's performance is presented in Tables 11 and 12, highlighting
its strong generalization to unseen environments and robustness to dynamic disturbances. The training
efficiency, generalization capability, and robustness achieved by offline RL further reinforce our
belief that offline RL methods will become a mainstream approach for rapid prototyping and iteration
in embodied intelligence systems.

Table 9: Network structure used in the offline RL method (Zhong et al., 2024), where  $8 \times 8$ -16S4 means 16 filters of size  $8 \times 8$  and stride 4, FC256 indicates a fully connected layer with dimension 256, and LSTM64 indicates that all sizes in the LSTM unit are 64.

Module	Mas	sk Encoder		Temporal Encoder	Actor	Critic
Layer#	CNN	CNN	FC	LSTM	FC	FC
Parameters	8×8-16 <i>S</i> 4	4×4-32 <i>S</i> 2	256	64	2	2

Table 10: The hyper-parameters used for offline training and the policy network.

Name	Value	Name	Value
Learning Rate	3e-5	LSTM update step	20
Discount Factor	0.99	LSTM Input Dimension	256
Batch Size	32	LSTM Output Dimension	64
LSTM Hidden Layer size	1		

1049 1050

1052

1037

1039 1040 1041

1043

#### 1051 C.2 VLM-BASED AGENTS

We built agents with a reasoning framework based on the Large Vision-Language Model. We employ
OpenAI GPT-40 as the base model. System prompt used in the navigation task, as shown in Figure 13
and system prompt used in the tracking task, as shown in Figure 12.

1056

#### 1057 C.3 HUMAN BENCHMARK FOR NAVIGATION

In the navigation task, we incorporated human evaluation as a baseline for comparison to demonstrate the existing gap between the current method and optimal navigation performance. Specifically, five male and five female evaluators participated in the assessment, performing the same navigation tasks under comparable conditions.

Before each human evaluator began their assessment, we provided a free-roaming perspective to familiarize them with the map structure and clearly conveyed the target's location and image. This ensured that human evaluators had a comprehensive understanding of the environment and the target's position. During the evaluation, the player was randomly initialized in the environment, and human evaluators used the keyboard to control the agent's movements. Each human evaluator repeated the experiment five times, providing multiple data points to ensure reliability and reduce variability in performance measurements. The termination conditions for the evaluation were identical to those applied to the RL-based agent, ensuring consistency in the comparison.

- 1072
- 1073
- 1074
- 1075
- 1076
- 1077

1078

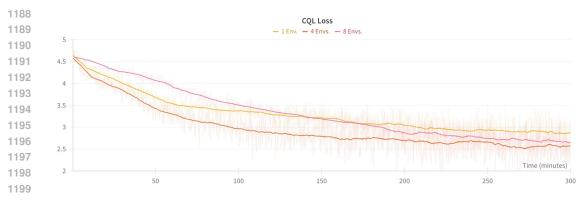
<sup>1070</sup> 1071

1080 1081 1082 1083 1084 1085 System Prompt used for active tracking 1086 Objective: 1087 You are an intelligent tracking agent designed to control the robot to track the person 1088 in the view. The first person in your view is your target. You need to provide concrete moving strategie to helo robot tracking the target in the given 1089 environment. 1090 Representation details: 1091 1. Moving instructions are concrete actions that the robot can take to adjust its viewpoint and distance to the target. The moving instructions include: -move closer: Move the robot closer to the target. This should be chosen when the 1093 target is too far away from the robot and there is no obstacle in the way. 1094 -move further: Move the robot further away from the target. This should be 2chosen when the target is too close to the robot and only part of the target body is 1095 visible in the view. 1096 -keep current: Maintain the current distance and angle between the robot and the target. This is chosen when the target is fully observable in the view and there is enough space in front of both tracker and target without any 1098 potential obstacles may cause collision and occlusion. -turn left: Turn the robot to left direction, the target will move towards the 1099 right side in next frame. 1100 -turn right: Turn the robot to right direction, the target will move towards the left side in next frame. 1101 Input Understanding: 1102 1.\*\*Image:\*\* We provide a first-person view observation of the robot to help you understand the surrounding environment. The observation is represented as a color 1103 image from the tracker's first-person perspective. 1104 Output Understanding: 1105 1. \*\*Moving Strategy:\*\* A temporal reasonable move strategy to adjust the robot 1106 viewpoint and distance to achieve robots's long-term tracking task. This should be represented as a concrete moving instructions, the instructions should be choose from "move closer", "move further" ,"keep current", "turn left","turn right". 1107 1108 Format - [Keep current]. 1109 Strategy Considerations: 1110 1.If the person's horizontal position in the robot's field of view deviates from the center by more than 25% of the image width, we consider the target to be on one 1111 side of the image, otherwise we say the target is near the center. 2.To provide a reasonable moving strategy, you should think step by step based on the 1112 input image and the following hints: 1113 1) If the person is too close to the robot and the target in the image is clipped, 1114 robot should move further first to obtain a better view. 2) If the person's size in the view is too small in the image, robot should move 1115 closer to obtain a better view. 1116 3) If the person may occluded by obstacles or structures in the future, the robot should move closer to avoid losing the person in the next frame. 1117 4) If the person is near the right edge in the image and there is no immediate 1118 obstacle in front of robot, the robot should turn right to keep person near center in the image. 1119 5) If there is immediate hinder obstacles in front of the robot, turn right or left to a clean space first. 1120 6) If there is any potential occlusion effect or obstacles on either side of the 1121 person's walking path, the robot should move closer to avoid losing the person 1122 in the next frame. 7) If there is no person in the current image, turn right or turn left to search the 1123 person. 1124 Instructions: 1. Provide ONLY the decision in the [output:] strictly following the format without 1125 additional explanations or additional text. 1126 1127 1128 Figure 12: System prompt used for tracking. 1129 1130 1131 1132

System Prompt used for navigation
Objective:
You are an intelligent navigation agent designed to control the robot to navigate the target object location based on first-person observation and provide a
relative position between the robot and the target. You need to provide an a
sequence to help the robot move to the target location.
Representation details:
1. Relative Position: This contains three elements, in the format - [Distance,
Direction, Height]. -Distance: The relative distance between the robot and the target object.
-Direction: The target object's relative direction to the robot, represented
degrees. \ A positive value represtent the target is on the right side of the ro
with corresponding angle and a negative value represent the targ
on the left side of the robot with corresponding angle. \ The absolute value of the angle larger than 90 degree means the targe
behind the robot. \
-Height: The relative vertical position, where a positive value indicates that
target is higher than the robot. 1. Actions: These are the movements the robot can perform to adjust its position.
available actions include:
-Move Forward: Propel the robot forward by 100 centimeter. -Move Backward: Propel the robot backward by 100 centimeter.
-Turn Left: Rotate the robot 15 degrees to the left.
-Turn Right: Rotate the robot 15 degrees to the right.
-Jump: Make the robot leap into the air, robot should use this action to jump obstacles or climb over stairs.
-Crouch: Lower the robot into a crouching position for 2 seconds, after which
will automatically stand up.
-Keep Current: Maintain the robot's current position without any movement.
Input Understanding:
1.**Image:** We provide a first-person view observation of the robot to help you understand the surrounding environment. The observation is represented as a
image from the robot's first-person perspective.
2.**Relative Position:** This data provides the target object's relative position
the robot, including the distance, direction, and height. The distance is mention in centimeters, the direction in degrees, and the height in centimeters.
Output Understanding:
1. **Action Sequence:** This is a series of Three continuous actions that the rob should take to navigate toward the target object. Each sequence must conside
provided relative position data and the first-person observation. \
The actions should be ordered logically to effectively mo
robot closer to the target, adjusting its direction distance, and height as needed. \
The action sequence should be clear and executable, enabl
the robot to reach the target efficiently while avoid obstacles and maintaining stability
in the format - [Action1, Action2, Action3]. Each action
be choose from the available actions mentioned above
Strategy Considerations:
1.Assessing Relative Position: Begin by evaluating the target object's relative
position in terms of distance, direction, and height to inform the action se
2.Action Combination for Navigation: Utilize the action sequence to create effect
combinations, each action will last for 1 seconds. For example: -Consider using multiple consecutive actions like [Move Forward, Jump, Ju
climb over the front obstacles or boxes.
-Consider using [Move Backward, Move Backward, Move Backward] to move the r
avoid a front wall or fence. 3.Obstacle Detection: Leverage the first-person observation to identify obstacles
Based on their location, formulate action sequences that facilitate smooth
navigation while avoiding collisions.
4.Efficient Pathing: Ensure the action sequence is designed to dynamically adjust robot movement torward target object, which is minimize the distance and direction
value in **Relative Position**.
5.Sequence Validation: Validate the generated action sequence and consider past memories to ensure it is practical given the current environment and obstacle
making long-term adjustments as necessary.
Instructions:
1.Provide ONLY the action sequence in the [output:] strictly following the format Action1, Action2, Action3], without additional explanations or additional te



Figure 13: System prompt used for navigation.





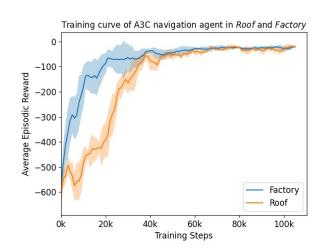


Figure 15: The learning curves for RL-based navigation agent in two environments: Roof and Factory. We use A3C (Mnih et al., 2016) to learn the navigation policy via trial-and-error interactions. In the Factory (blue line plot), the number of asynchronous workers is set to 4, while in the Roof environment (orange line plot), the number of asynchronous workers is set to 6.

1223 D ADDITIONAL RESULTS

1225 D.1 LEARNING CURVE

We provide the CQL loss curve under the *1 Env.*, *4 Envs. and 8 Envs.* training setup. As shown in Figure 14, the offline model approaches convergence after two hours and we continued training for another three hours after nearing convergence, observing no significant further decrease in the loss. Note that the offline training was conducted on a Nvidia RTX 4090 GPU.

1231 1232

1201 1202 1203

1205

1207

1208

1209 1210

1211 1212

1213

1214

1215

1216

1217

1222

1226

#### D.2 EVALUATE TRACKING AGENTS ACROSS 16 UNSEEN ENVIRONMENTS

1233 We provide the detailed quantitative evaluation results (episodic returns, episode length, success 1234 rate) of the RL-based embodied tracking agents across 16 environments, listed in Table 11. In each 1235 environment, we report the average results over 50 episodes. The results show that in the *Palace Maze*, 1236 which contains abundant structural obstacles, the agent's tracking performance was generally weaker 1237 compared to the other three categories. In contrast, the agent performed generally better in *Lifelike* Urbanity, characterized by its relatively regular and flat terrain. Additionally, we observed that as 1239 the diversity of the training environments increased, the agent's tracking performance improved across all four environment categories. This highlights the positive impact of diverse training data 1240 on enhancing the agent's overall tracking effectiveness. We also provide vivid demo videos in 1241 https://unrealzoo.notion.site/task-evt.

1242 Table 11: Quantitative evaluation results of the offline RL method across 16 environments. The 1243 environments are grouped into four categories: Compact Interior, Wildscape Realm, Palace Maze, and 1244 Lifelike Urbanity. The table compares the performance of agents trained on different offline dataset settings: 1 Env. (single environment), 2 Envs. (two environments), and 8 Envs. (eight environments). 1245 Each cell presents three metrics from left to right: Average Episodic Return (ER), Average Episode 1246 Length (EL), and Success Rate (SR). 1247

1248					
1249	Category	Environment Name	1 Env.	2 Envs.	8 Envs.
1250	Category		ER/EL/SR	ER/EL/SR	ER/EL/SR
1251		Bunker	241/412/0.56	245/391/0.56	234/429/0.70
1252	Compact	StorageHouse	213 /424 /0.68	275/449/0.76	170/434/0.64
1253	Interior	SoulCave	229/402/0.60	252/422/0.56	206/405/0.58
1250		UndergroundParking	179/391/0.56	250/424/0.62	184/410/0.60
1255		Desert Ruins	209/392/0.54	293/449/0.70	277/453/0.70
1256	Wildscape	GreekIsland	245/411/0.62	264/423/0.64	257/466/0.78
1257	Realm	SnowMap	204/399/0.62	322/456/0.78	278/474/0.86
1258		RealLandscape	171 /383/0.42	225/372/0.44	223/444/0.70
1259		WesternGarden	230/403/0.54	209/408/0.54	296/472/0.82
1260	Palace	TerrainDemo	232/411/0.56	233/403/0.56	192/411/0.56
1261	Maze	ModularGothicNight	190/360/0.52	244/423/0.62	272/456/0.76
1262		ModularSciFiSeason1	168/365/0.42	172/354/0.42	211/393/0.48
1263		SuburbNeighborhoodDay	224/422/0.64	328/457/0.72	242/457/0.76
1264	Lifelike	DowntownWest	296/460/0.78	317/456/0.76	292/469/0.86
1265	Urbanity	Factory	278/434/0.64	291/452/0.74	249/435/0.64
1266	-	Venice	295/441/0.70	323/448/0.82	294/474/0.84

1266 1267

1268 Table 12: Quantitative evaluation results of the tracking agents across 4 different category environ-1269 ments with 4 distractors (4D), 8 distractors (8D), and 10 distractors (10D) respectively. The 1270 table compares the performance of agents trained on different offline dataset settings: 1 Env. (single environment), 2 Envs. (two environments), and 8 Envs. (eight environments). Each cell presents 1271 three metrics from left to right: Average Episodic Return (ER), Average Episode Length (EL), and 1272 Success Rate (SR). 1273

1274					
1275	Category	Environment Name	1 Env.	2 Envs.	8 Envs.
1276			ER/EL/SR	ER/EL/SR	ER/EL/SR
1277	Compact Interior	StorageHouse (4D)	117/343/0.40	181/375/0.52	190/428/0.62
1278		StorageHouse (8D)	143/341/0.34	151/338/0.44	165/366/0.49
1279		StorageHouse (10D)	81/324/0.36	109/331/0.42	107/357/0.50
1280	Wildscape Realm	DesertRuins (4D)	317/469/0.72	333/456/0.70	354/466/0.74
1281		DesertRuins (8D)	213/406/0.50	316/445/0.58	267/444/0.68
1282		DesertRuins (10D)	188/390/0.44	252/382/0.50	253/447/0.64
1283	Palace	TerrainDemo (4D)	221/398/0.44	286/454/0.65	312/460/0.77
1284	Maze	TerrainDemo (8D)	211/384/0.39	239/412/0.49	252/420/0.52
1285		TerrainDemo (10D)	189/377/0.36	232/404/0.48	224/429/0.66
1286	Lifelike Urbanity	SuburbNeighborhoodDay (4D)	192/407/0.46	256/381/0.50	265/392/0.60
1287		SuburbNeighborhoodDay (8D)	131/325/0.36	229/369/0.48	247/385/0.56
1288		SuburbNeighborhoodDay (10D)	162/355/0.44	180/340/0.40	165/376/0.44

1289 1290

1291

D.3 EVALUATE TRACKING AGENTS ACROSS UNSEEN SOCIAL ENVIRONMENTS

1293 We select 4 environments from different categories as the testing environments, including Storage-House, DesertRuins, TerrainDemo, and SurburNeighborhoodDay. We test the distraction robustness 1294 of the social tracking agents by adding different numbers of distractors (4, 8, 10) in the environment. 1295 The distractors randomly walk around the environment, which may produce various unexpected

1296	perturbations to the tracker, such as visual distractions, occlusion, or blocking the tracker's path. As
1297	shown in Table 12, the tracking performance of the three agents steadily decays with the increasing
1298	number of distractors.
1299	number of distractors.
1300	
1301	
1302	
1302	
1303	
1304	
1305	
1307	
1308	
1309	
1310	
1311	
1312	
1313	
1314	
1315	
1316	
1317	
1318	
1319	
1320	
1321	
1322	
1323	
1324	
1325	
1326	
1327	
1328	
1329	
1330	
1331	
1332	
1333	
1334	
1335	
1336	
1337	
1338	
1339	
1340	
1341	
1342	
1343	
1344	
1345	
1346	
1347	
1348	
1349	